COUNTY COURT JOURNAL

AFTER RECORDING, RETURN & SEND ALL TAX STATEMENTS TO:

Nick Petersen & Skyler Veek
Tax Lot # T2S 10W 5BB & 5BC
8165 Magnolia Drive
Tillamook, OR 97141

Barry & Elizabeth Ann Batchelder-Boring
Tax Lot # T2S 10W 5BB & 5BC
1695 Fernwood Drive
Tillamook, OR 97141

David V. Harmsen
Tax Lot # T2S 10W 5BB & 5BC
2427 N. Willamette Bouleveard
Portland, OR 97217

Robert P. & Nancy J. Zavada Tax Lot # T2S 10W 5BB & 5BC 2522 NE 50th Avenue Portland, OR 97213



BEFORE THE BOARD OF COUNTY COMMISSIONERS
FOR THE COUTY OF TILLAMOOK IN THE STATE OF OREGON

In the Matter of the Vacation of)	ORDER
a Portion of Old State Road #686)	201
Tillamook County, Oregon)	#19-026

This matter came before the Tillamook County Board of Commissioners on May 08, 2019 at the request of Chris Laity, Public Works Director, Public Works, Road Department, at which time it appears that Road Vacation Petition #19-544 was filed by property owner on January 30, 2019 in accordance with ORS 368.341. The road to be vacated is described in the attached Exhibit A.

The Board being fully advised in the premises, records and files herein, makes the following findings:

1. The Road Vacation Petition #19-544 was properly filed with the Tillamook County Clerk on January 30, 2019, in accordance with ORS 368.341.

Tillamook County, Oregon 05/15/2019 11:05:01 AM

DEED-VACAT \$75.00 \$11.00 \$61.00 \$10.00 \$25.00 \$15.00 - Total =\$197.00



2019-002642

I hereby certify that the within instrument was received for record and recorded in the County of Tillamook, State of Oregon.


Tassi O'Neil, Tillamook County Clerk

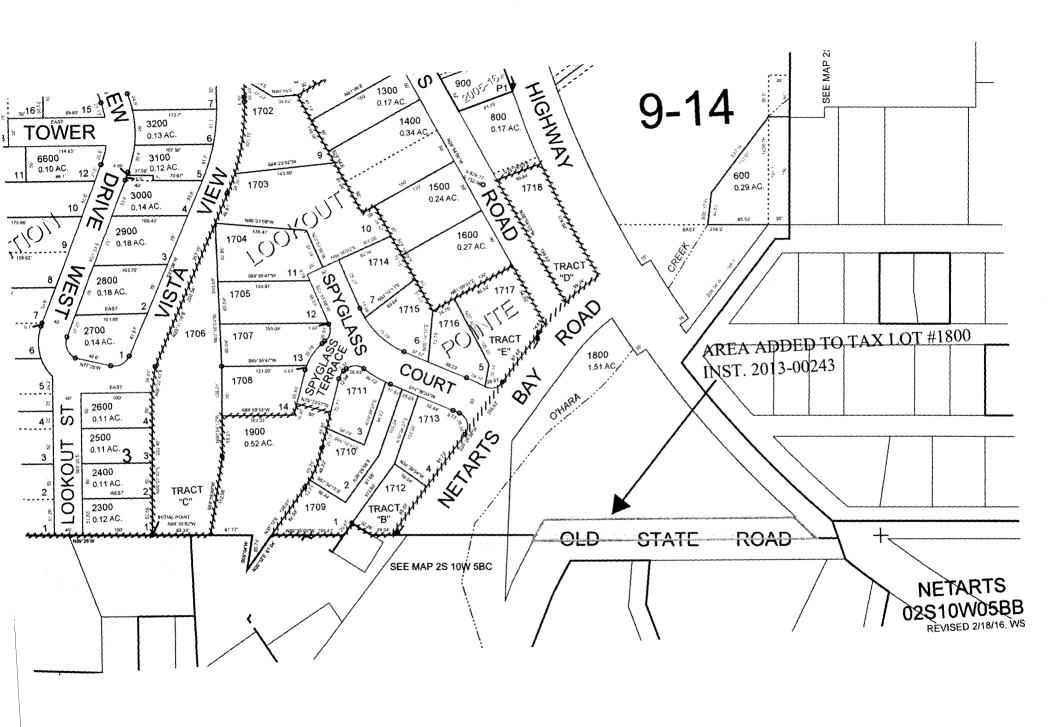
- 2. The Petitioners own 100% percent of the properties fronting the road vacation.
- 3. The road to be vacated is legally a Public Road.
- 4. The road to be vacated is a County Road.
- 5. Public Notices were not required as a part of this petition as indicated in ORS 368.351.
- 6. The Tillamook County Director of Public Works prepared and filed with the Board a written report which includes the assessment that the proposed vacation would be in the public interest, in accordance with ORS 368.351.
- 7. Therefore, after considering the Tillamook County Director of Public Works' Engineer Report, records and files regarding this matter, the Board determines that the proposed vacation of the above described road is in the public interest, and that the above described road should be vacated.

NOW THEREFORE, IT IS HEREBY ORDERED THAT:

8. In accordance with ORS 368.351, the road as described in Exhibit A be and hereby is vacated.

DATED this Str DAY OF May		, 2019.		
THE BOARD OF COMMISSIONERS FOR THEAMOOK COUNTY, OREGON	Aye	Nay	Abstain/Abs	ent
David Yamamoto, Chair				
Bill Baertlein, Vice-Chair	<u> </u>			
Mary Faith Bell, Commissioner	*			- 1/2/1002 15
ATTEST: Tassi O'Neil, County Clerk	APPF	ROVED	AS TO FOR	M:
By: Market Market Special Deputy	Joel V	N. Stev	ens, County	Counsel



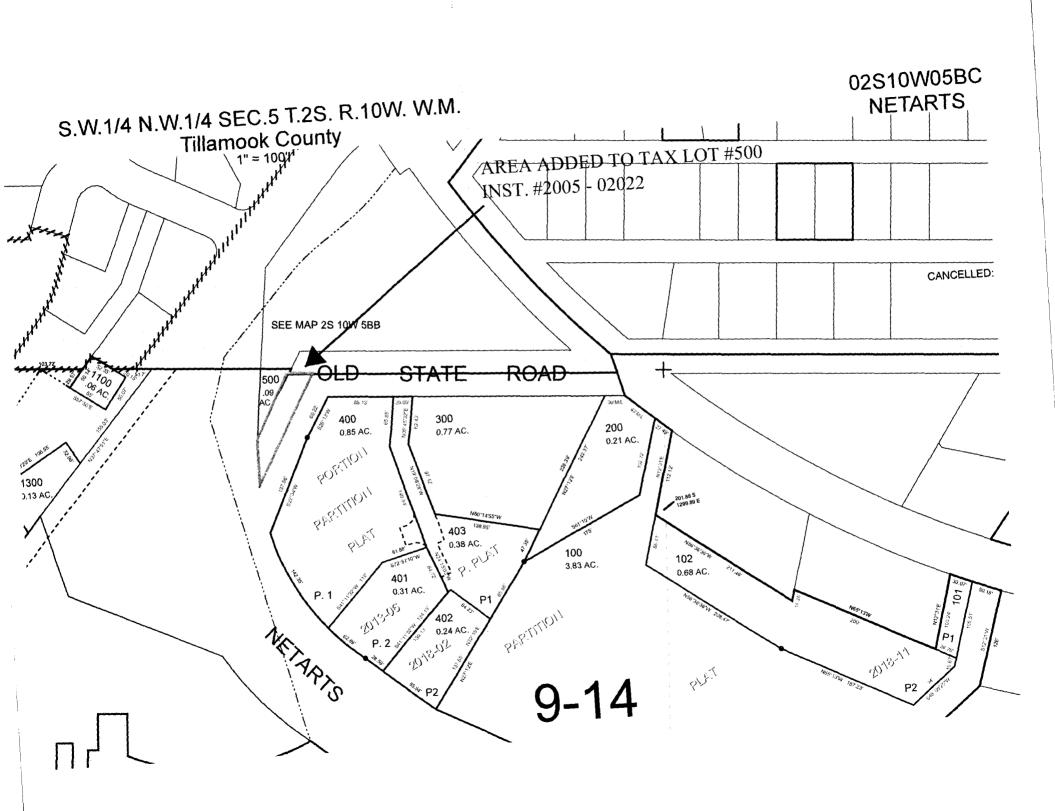


DESCRIPTION FOR INSTRUMENT # 2013-243 ADDITION

BEGINNING AT A POINT THAT IS \$89°02'00"E, 977.74 FROM THE NORTH WEST CORNER OF GOVERNMENT LOT 1, SECTION 5, T.2 S.,R.10 W., W.M. THENCE S 5°57'59"W, 30.09' TO A 5/8" IRON ROD AS SHOWN ON PARTITION PLAT 2013-06

THENCE S 89°02'00"E, 251.81'
THENCE N 27°12'09"E, 18.27' TO THE WESTERN BOUNDARY OF O.S.H. # 131
THENCE ALONG THE BOUNDARY N 47°39'35" W, 20.60'
THENCE S 89°02'00"W, 241.80' TO THE POINT OF BEGINNING

CONTAINING 7587 SQ FT OR 0.17 ACRES



DESCRIPTION FOR INSTRUMENT # 2005-2022 ADDITION

BEGINNING AT A POINT THAT IS \$89°02'00"E, 977.74' FROM THE NORTH WEST CORNER OF GOVERNMENT LOT 1, SECTION 5 T.2 S.,R.10 W., W.M., THENCE N89°02'00"W, 131.24' TO THE TRUE POINT OF BEGINNING.

THENCE S 28°13'00"W, 80.00'

THENCE S 22°34'00"W, 96.70' TO THE EASTERN BOUNDARY OF THE TILLAMOOK COUNTY ROAD, NETARTS BAY ROAD.

THENCE ALONG THE EASTERN BOUNDARY OF THE COUNTY ROAD BEING A 309.26' RADIUS CURVE TO THE RIGHT

WITH THE LONG CHORD BEARING OF

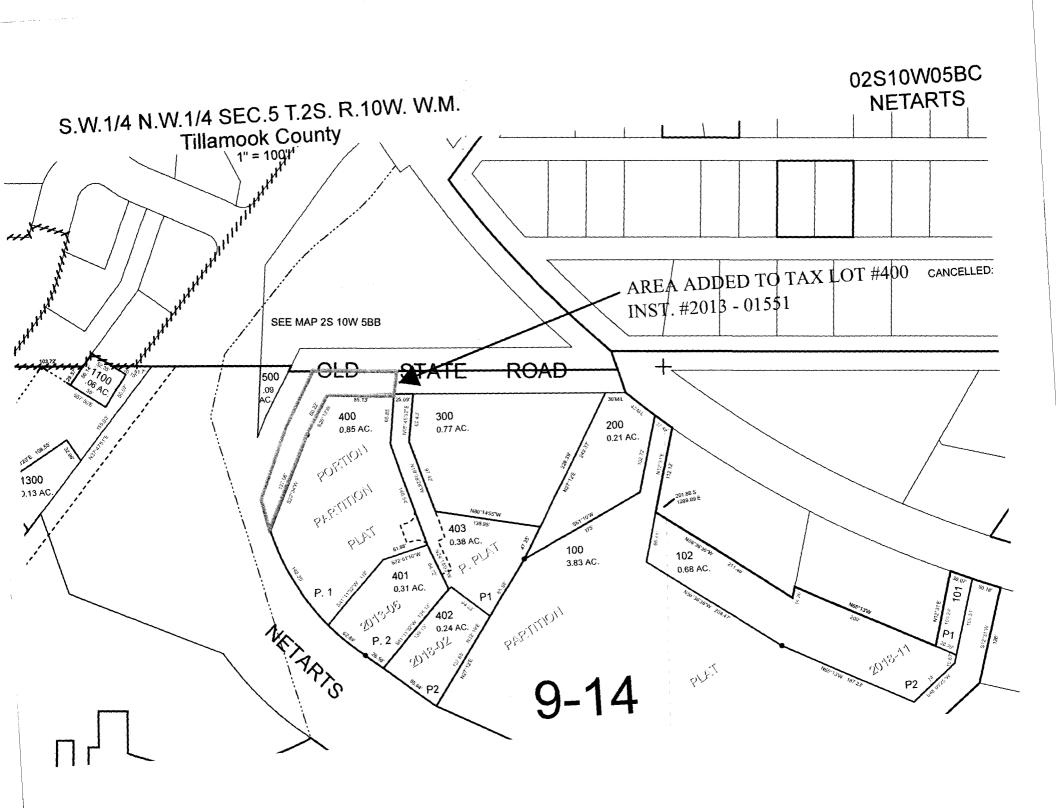
N1°04'06"W, 74.16'

THENCE N 22°35'49"E, 33.14

THENCE N 28°13'00"E, 63.11'

THENCE S 89°02'00"E 33.75' TO THE TRUE POINT OF BEGINNING

CONTAINING 3932 SQ FT OR 0.09 ACRES



DESCRIPTION FOR INSTRUMENT # 2013-01551 ADDITION

BEGINNING AT A POINT THAT IS S 89°02'00"E, 977.74' FROM THE NORTH WEST CORNER OF GOVERNMENT LOT 1, SECTION 5, T.2 S., R.10 W., W.M., THENCE N 89°02'00" W, 27.71' TO THE TRUE POINT OF BEGINNING.

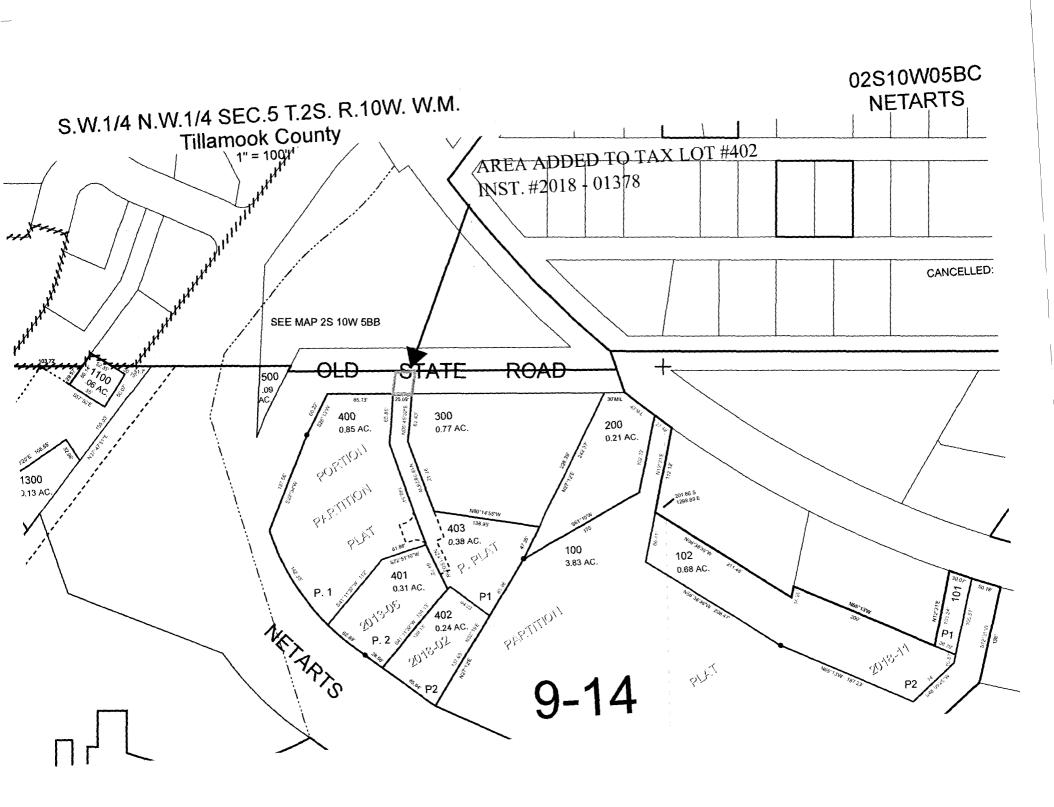
THENCE N 89°02'00"W, 103.53' THENCE S 28°13'OO"W, 80.00' THENCE S22°34'00"W, 96.70'

THENCE ALONG A 309.26' RADIUS CURVE TO THE LEFT WITH THE LONG CHORD

BEARING S 12°45'27"E, 51.96' THENCE N 22°34'00"E, 137.56' THENCE N 28°13'00"E, 60.32' THENCE S 89°02'00" E, 85.17' THENCE N 0°58.00' E, 29.98'

TO THE TRUE POINT OF BEGINNING

CONTAINING 8457 SQ FT OR 0.19 ACRES



DESCRIPTION FOR INSTRUMENT # 2018-01378

BEGINNING AT A POINT WHICH IS \$ 89°02'00"E, 977.74' FROM THE NORTH WEST CORNER OF GOVERNMENT LOT 1, SECTION 5, T.2 S.,R.10 W., W.M. AND WHICH IS THE TRUE POINT OF BEGINNING

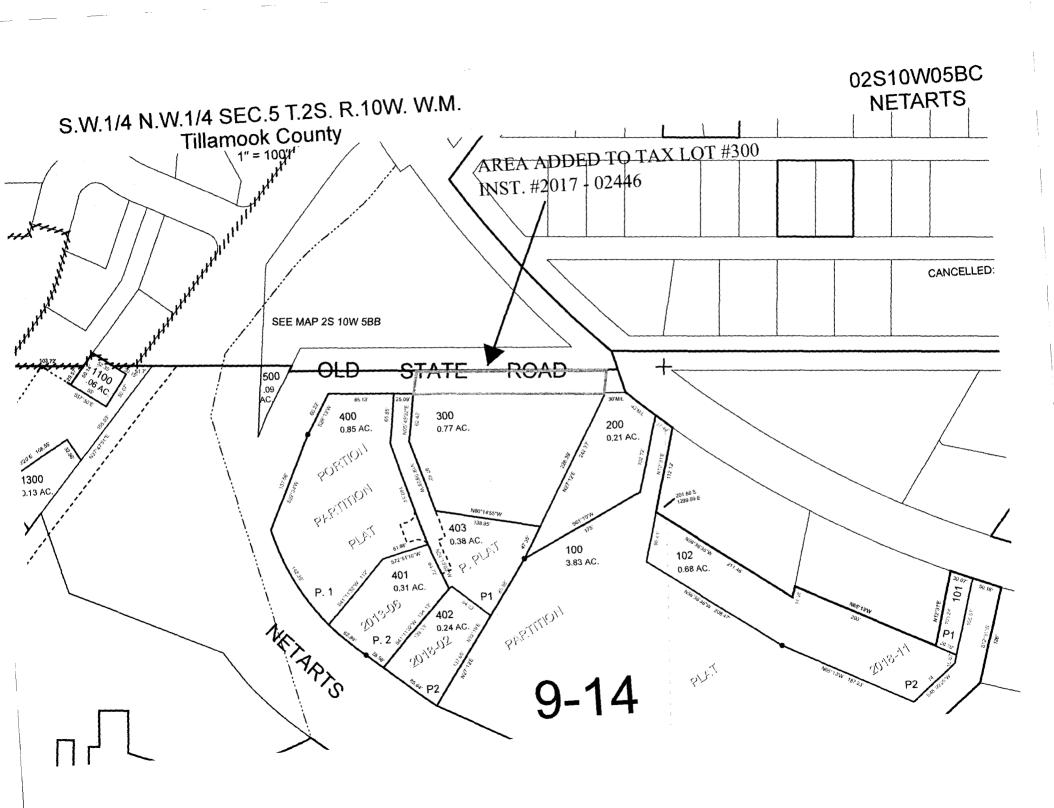
THENCE S 5°57'59"W, 30.09' TO A 5/8" IRON ROD AS SHOWN ON TILLAMOOK COUNTY SURVEYOR MAP P-1033

THENCE N 89°02'00"W, 25.09' TO A 5/8" IRON ROD AS SHOWN ON TILLAMOOK COUNTY SURVEYOR MAP P-1033

THENCE N 0°58'00"E, 29.98'

THENCE S 89°02'00"E, 27.71' TO THE POINT OF BEGINNING

CONTAINING 795 SQ FT OR 0.02 ACRES

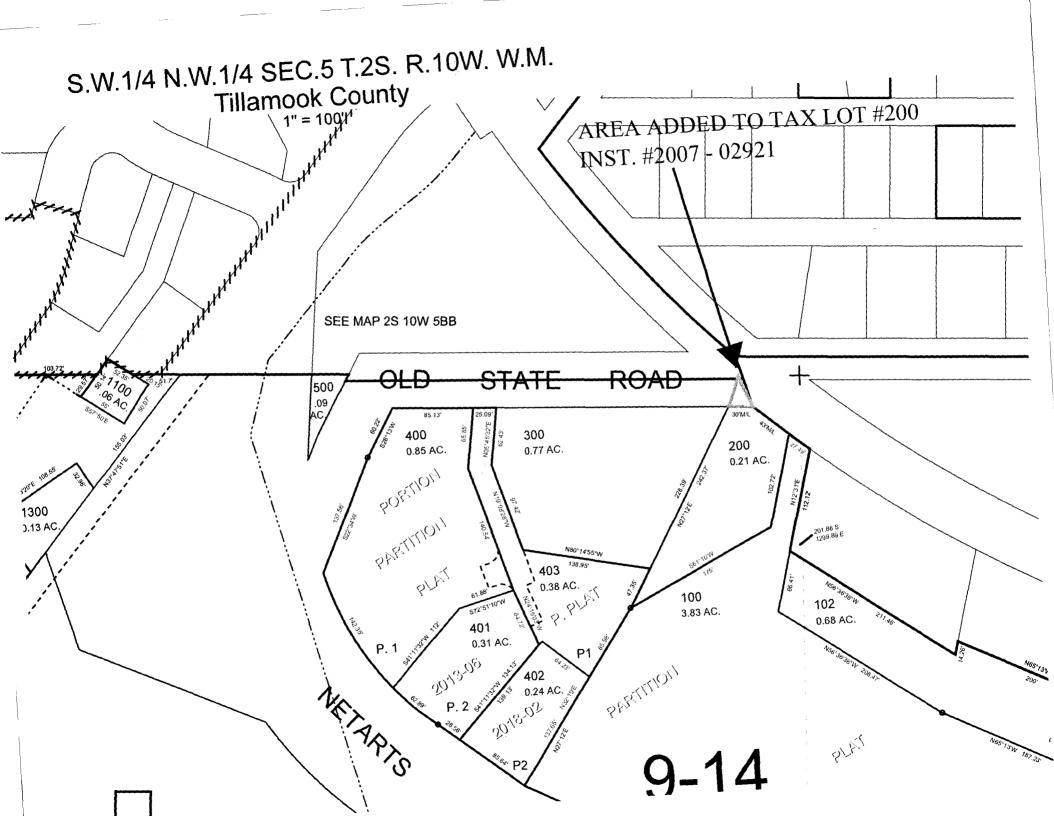


DESCRIPTION FOR INSTRUMENT # 2017-02446 PARCEL 1

BEGINNING AT A POINT THAT IS S 89°02'00" E, 977.74' FROM THE NORTH WEST CORNER OF GOVERNMENT LOT 1, SECTION 5, T.2 S., R.10 W., W.M.

THENCE S 89°02'00"E, 241.80' TO THE WESTERN BOUNDARY OF O.S.H. # 131
THENCE ALONG THE WESTERN BOUNDARY OF O.S.H. # 131, N47°39'35"W, 45.35'
THENCE N 89°02'00"W, 357.31'
THENCE S 28°13'00"W, 33.75'
THENCE S 89°02'00"E, 164.99' TO THE POINT OF BEGINNING

CONTAINING 11,437 SQ FT OR 0.26 ACRES



DESCRIPTION FOR INSTRUMENT # 2007-02921 ADDITION

BEGINNING AT A POINT THAT IS S 89°02'00"E, 977.74' FROM THE NORTH WEST CORNER OF GOVERNMENT LOT 1, SECTION5 T.2 S., R.10 W., W.M., THENCE S 5°57'59"W, 30.09' TO A 5/8" IRON ROD AS SHOWN ON TILLAMOOK COUNTY SURVEYOR MAP P-1033, THENCE S 89°02'00"E, 251.81' TO THE TRUE POINT OF BEGINNING.

THENCE N 27°12'09"E, 18.27' TO THE WESTERLY BOUNDARY OF O.S.H.131 THENCE ALONG THE WESTERLY BOUNDARY OF O.S.H.# 131 S 47°39'35"E,24.79' THENCE N 89°02'00"W, 26.68' TO THE TRUE POINT OF BEGINNING.

CONTAINING 218 SQ FT